THE 2013 HYPOXIA WATCH PROGRAM

L. Nelson May Jr.
U.S. Dept. of Commerce
National Oceanic and Atmospheric Administration
National Marine Fisheries Service
Southeast Fisheries Science Center
Mississippi Laboratory
Stennis Space Center, Mississippi



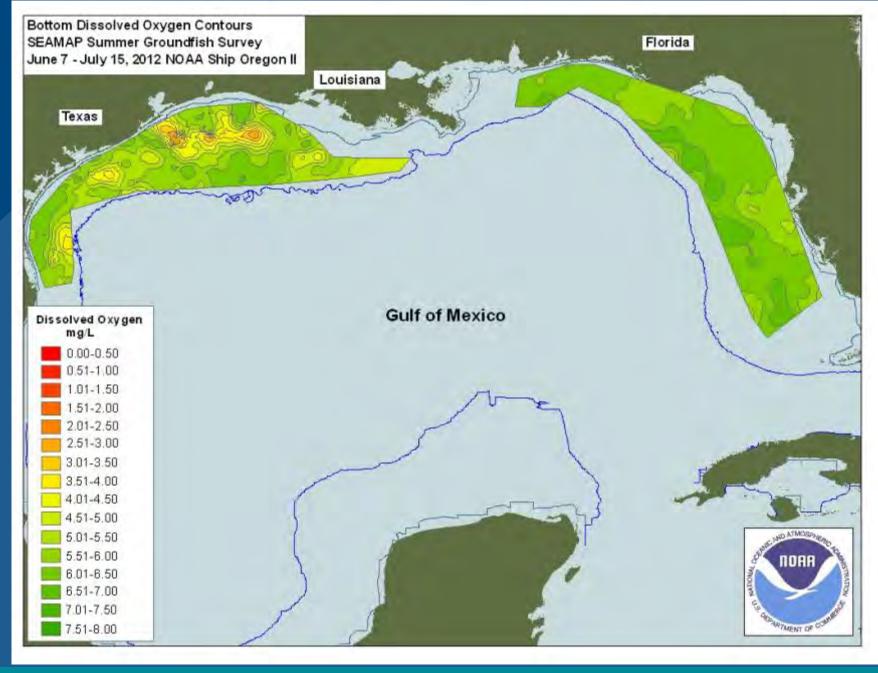


OBJECTIVE:

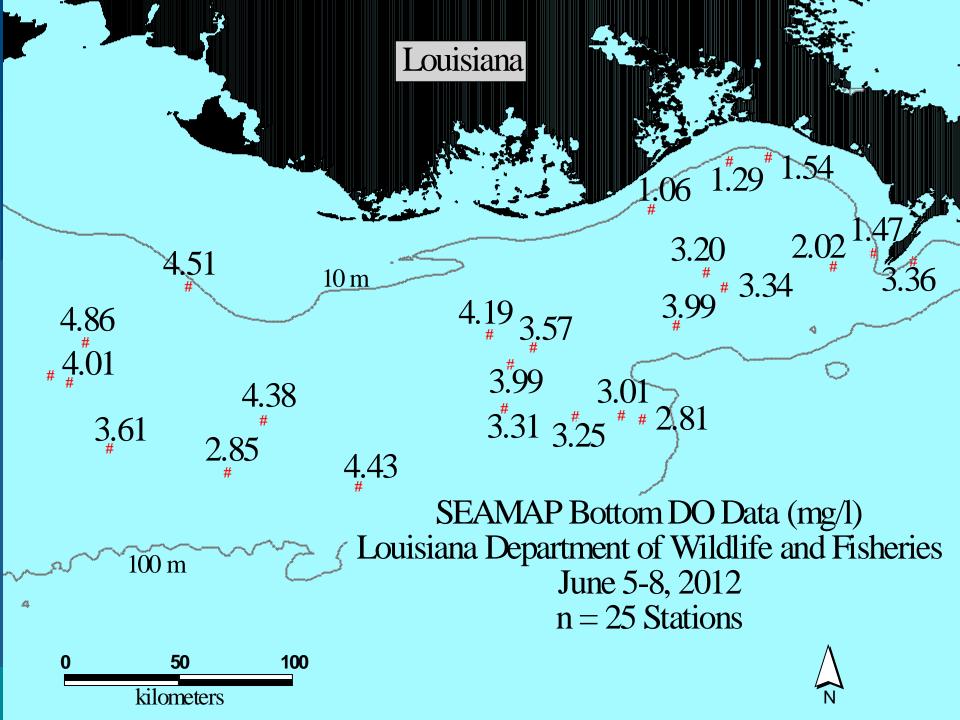
Generate maps of bottom dissolved oxygen (DO) in near real time (NRT) from data acquired by the NOAA Ship Oregon II during the SEAMAP summer bottom trawl survey.

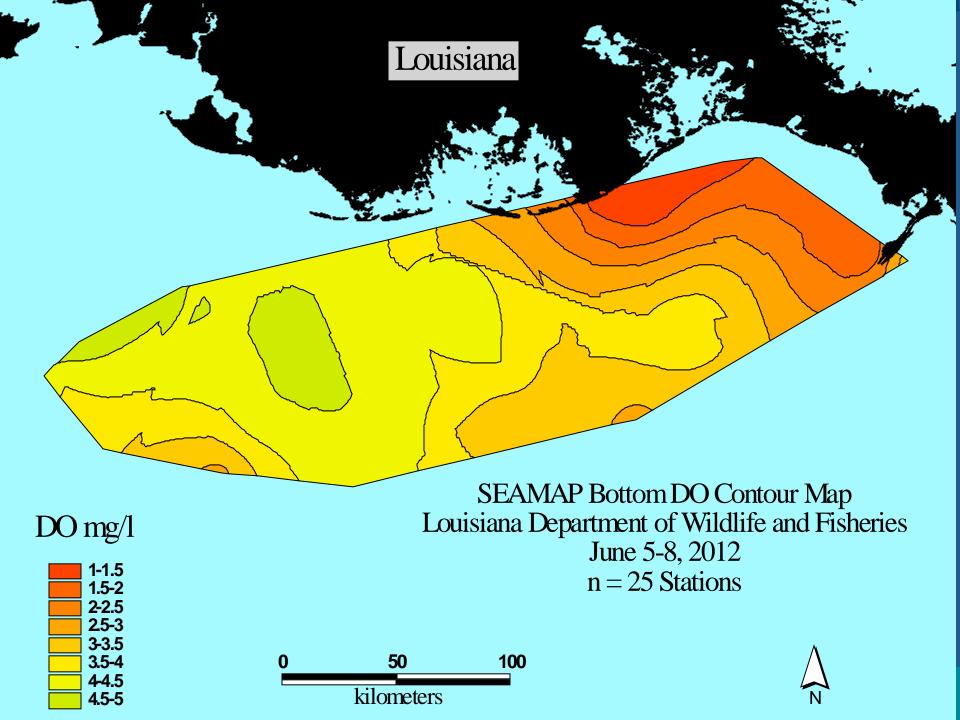
- Maps of bottom DO are made publically available in NRT
- Collaborative effort between NCDDC, NMFS, and CoastWatch
- A lot of hard-working staff make this effort happen
- Example of NOAA partnership that works



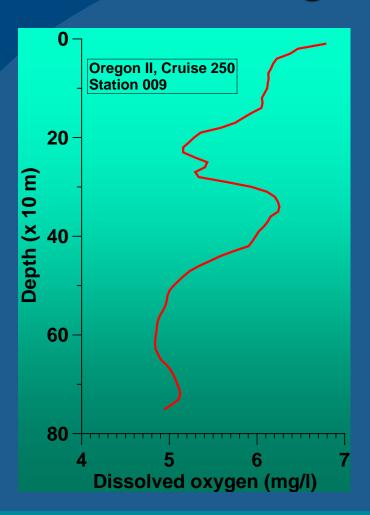








Process and Quality Control the Data using Sea-Bird Software



Processed variables:

- Depth (1 m bins)
- Density (kg/m^3)
- Water temperature (deg C)
- Salinity (PSU)
- Dissolved oxygen (mg/l)
- Percent oxygen saturation
- Beam transmittance (%)
- Fluorescence (mg/^m3)



NODC ARCHIVE ENVIRONMENTAL PROFILES SEAMAP SUMMER GROUNDFISH CRUISES

• 2001-2008, n = 1,519 profiles, accession number: 0069702

2009-2012, n = 1,025 profiles, accession number: TBA



ACQUISITION OF COLLATERAL DATA SEAMAP SUMMER BOTTOM TRAWL SURVEY

- Collection of biological specimens
- Water samples for nutrient analysis
- Data for large marine ecosystems models, e.g., stomach contents
- Glider deployment and retrieval
- Deployment of other sampling gear



FY2013 OPERATIONS PLAN

- Three cruise legs: June 7 July 19
- Anticipate data about June 11th
- E-mail lists for DO data
 - ♦ Bottom DO file (2001-present, CSV format)
 - Environmental profiles (2011-present, Sea-Bird ASCII format)
- No point DO data or environmental profiles will be distributed from the web site



CONTACT INFORMATION:

E-mail: Nelson.May@noaa.gov

Telephone: 228-688-1213

Cell telephone: 228-323-0284

